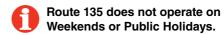
	Monday to Friday	Ŀ		Ŀ
map ref	Route	135	130	135
		am	pm	pm
Δ	Fingal Bay Shops (Marine Dr)		2.00	
3	Shoal Bay Resort (Shoal Bay Rd)		2.10	
<b>(3</b> )	Nelson Bay (Coles, Donald St)	7.25	2.20	
0	Salamander Shopping Centre	7.35	2.35	»2.35
0	Soldiers Point (Ridgeway Ave)			
$\mathbf{Q}$	Taylors Beach (Roundabout)			<b>T</b> 2.40
(3)	Birubi Point (Fitzroy St)			
•	Anna Bay Shops (Gan Gan Rd)	7.45		
0	Bobs Farm School (Marsh Rd)	7.55		
•	Salt Ash School	8.03		3.00
Φ	Raymond Terrace	8.30		3.20





For Route Map see fold out page →

## **Explanations**

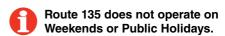
- T\_ Bus travels into Taylors Beach.
- Change bus for through travel.
- .... Bus does not operate past this timing point.
- Wheelchair accessible service.

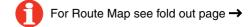


## Raymond Terrace to Nelson Bay via Salamander Bay

POLIT STEPHENS GOACHES

	Monday to Friday	Ŀ		Ŀ	Ŀ	Ŀ
map ref	Route	135	130	135	134	130
		am	am	pm	pm	pm
Ø	Raymond Terrace	8.40		3.20		
0	Salt Ash School	9.10		3.48		
0	Bobs Farm School (Marsh Rd)			3.55		
•	Anna Bay Shops (Gan Gan Rd)	9.25	»9.25	4.10	»4.10	»4.25
(3)	Birubi Point (Fitzroy St)		9.28			4.28
<b>(</b>	Taylors Beach (Roundabout)				4.15	
0	Soldiers Point (Ridgeway Ave)				4.29	
0	Salamander Shopping Centre		9.45			4.45
<b>(3</b> )	Nelson Bay (opposite Coles, Donald St)		9.57			4.57
3	Shoal Bay Resort (Shoal Bay Rd)		10.05			5.05
Δ	Fingal Bay Shops (Marine Dr)		10.15			5.15
	<del> </del>					





## **Explanations**

- Change bus for through travel.
- .... Bus does not operate past this timing point.
- 其 Wheelchair accessible service.